Chilterns Beechwoods Special Area of Conservation

Mitigation Strategy for Ashridge Commons and Woods Site of

Special Scientific Interest

To support the Habitats Regulations Assessment for Dacorum Borough Council; Buckinghamshire Council; Central Bedfordshire Council; St. Albans City and District Council

## Part A – Strategic Guidance (common guidance for affected authorities)

# Contents

1.	INT	FRODUCTION	5
	1.1.	The Chilterns Beechwoods Special Area of Conservation	5
	1.2.	Purpose and scope of the document	7
	1.3.	Legislation and Strategic policy framework	7
	На	bitats Regulations	7
	Na	tional Planning Policy Framework (Updated 2021)	8
	1.4.	Partnership working and spatial area covered by this guidance	8
	1.5.	Strategic Environmental Appraisal of this Mitigation Strategy	8
	1.6.	Habitats Regulations Assessment of this Mitigation Strategy	9
2.	ВА	CKGROUND: THE EVIDENCE OF EXISTING RECREATIONAL PRESSURE AT THE SAC	11
	2.1.	Recreational Use of Ashridge Commons and Woods SSSI	11
	2.2.	Impacts from recreation	11
	2.3.	Ecological Impacts and the Need for Mitigation	12
3.	STF	RATEGIC GUIDANCE FOR DEVELOPERS AND LANDOWNERS	15
	3.1.	Overview of the Habitats Regulations Assessment	15
	3.2.	Stage 1: Screening Proposals	16
	Bu	ffer Zones and the Location of Development – 12.6 kilometre Zone of Influence	16
	Bu	ffer Zones and the Location of Development – 500 metre Avoidance Zone	18
	But	ffer Zones and the Location of Development – Proposals that are partly located within	
	Тур	pes of development proposals affected	20
	Ар	plication types - General	21
	Ар	plication types – Full and Outline Planning Applications	21
	Ар	plication types – Prior Approvals / Permitted Development	21
		st-permission application types – Reserved Matters, Discharge of Conditions, Non-Mat	
	Ар	plication types not affected	22
	Pre	e-application Advice	22
	3.3.	Stage 2: An Appropriate Assessment of Proposals	23
	3.4.	Strategic Access Management and Monitoring Strategy (SAMMS)	25
	Key	y Principles	25
	Ov	erall Cost of SAMMS	25
	Ар	portionment of Cost to each Authority	25
	3.5.	Suitable Alternative Natural Greenspace (SANG)	26

		Key	Principles	26
		Guid	dance on securing SANG as part of new Development	26
		Guid	dance for Creating a Suitable SANG	27
		Add	itional guidance for enhancing an existing open space to become SANG	31
		Mar	nagement Plans for Candidate SANGs	32
		Visit	or Surveys for Candidate SANGs	32
	3.	6.	Gateway site(s)	33
4.		Imp	lementation, Monitoring, Review and Governance	35
	4.	1.	Implementation	35
	4.	2.	Monitoring and Review	35
	4.	3.	Governance	36
5.		Dac	orum Borough Council Spatial Policy Framework	37
6.		How	Dacorum Borough Council will secure contributions	38
		Opti	on 1: Unilateral Undertaking (UU) under Section 106	38
		Opti	on 2: Section 106 Agreement (S.106 Agreement)	38
7.		Stra	tegic SANG managed by Dacorum Borough Council	39
	7.	1.	Allocations Protocol where Strategic SANG Capacity is limited	39
		Whe	en Strategic SANG capacity will not be made available	39
		Whe	en Strategic SANG capacity will be prioritised	40
8.		Cha	nges to the Planning Application Process for Qualifying Development	41
	8.	1.	Expectations of Applicants	41
		In a	dvance of submitting a planning application	41
		Afte	r submitting the planning application / Application is under consideration	43
		Case	e officer made a recommendation to approve or refuse the application	43
		Subs	sequent applications linked to the original planning permission	44
		Dev	elopment is about to commence on site	44
		Dev	elopment of the site is delayed	44
		Dev	elopment has commenced on site but no contributions have been made	44
		A pla	anning permission expires	45

## **Appendices**

Appendix A: SAMMS Projects and Costs table

Appendix B: Planned Housing growth

Glossary and abbreviations

## **IMPORTANT NOTE**

This document sets out a mitigation strategy to avoid adverse public access and disturbance impacts from development on the integrity of the Chilterns Beechwoods SAC at Ashridge Commons and Woods Site of Special Scientific Interest (SSSI).

This document will be reviewed periodically to reflect any changes to national planning policy or guidance, legislative changes, any case law or any changes required from updated evidence collected by the Council.

Please ensure that you are using the most up to date information.

Version	Date	Comments
V1 15 November 2022		

#### 1. INTRODUCTION

## 1.1. The Chilterns Beechwoods Special Area of Conservation

- 1.1.1. The Chilterns Beechwoods SAC represents the most extensive area of native beech woodland in England. The SAC extends for 1,276.5ha and is designated for the following qualifying features:
  - H9130 Asperulo-Fagetum beech forests ('Beech forests on neutral to rich soils')
  - H6210 Semi-natural dry grasslands and scrubland facies on calcareous substrates (*Festuco-Brometalia*). ('Dry grasslands and scrublands on chalk or limestone').
  - S1083 Stag Beetle Lucanus cervus.
- 1.1.2. The Beech woods vary in composition and character depending on slope, substate, aspect and soil depth. Notable or rare plants associated with the beech woodland include Coralroot *Cardamine bulbifera*, Southern Woodrush *Luzula forsteri*, Red *Helleborine Cephalanthera rubra* and Lesser Hairy-brome *Bromopsis benekenii*. The woods have also held Ghost Orchid *Epipogium aphyllum*.
- 1.1.3. The grassland interest of the SAC relates to species-rich chalk grassland and this has a restricted distribution within the SAC, with the main areas being Windsor Hill and Ellesborough and Kimble Warrens.
- 1.1.4. The Stag Beetle is the UK's largest terrestrial beetle and the larvae live in decaying tree stumps and fallen timber where these lie in contact with the ground. Population numbers of the stag beetle are generally in decline across Europe and the species is classified as 'near threatened' by the International Union for Conservation of Nature (IUCN)<sup>1</sup>.
- 1.1.5. The Chilterns Beechwoods SAC is made up of nine separate sites scattered across the Chilterns. It includes sites within Berkshire (6.71%), Buckinghamshire (43.19%), Hertfordshire (35.07%) and Oxfordshire (15.03%). The component parts of the SAC are also Sites of Special Scientific Interest (SSSIs) and are listed as follows:
  - Ashridge Commons and Woods SSSI;
  - Aston Rowant Woods SSSI;
  - Bisham Woods SSSI;
  - Bradenham Woods, Park Wood and the Coppice SSSI;
  - Ellesborough and Kimble Warrens SSSI;
  - Hollowhill & Pullingshill Woods SSSI;
  - Naphill Common;
  - Tring Woodlands SSSI; and
  - Windsor Hill SSSI.

<sup>&</sup>lt;sup>1</sup> https://www.iucnredlist.org/species/157554/5094499

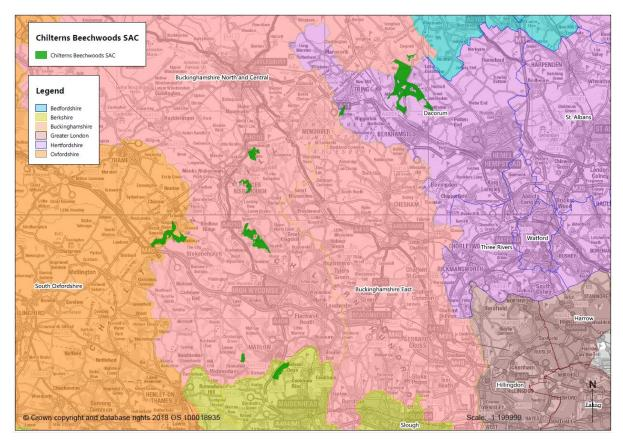


Figure 1: The extent of the Chilterns Beechwoods SAC

## Ashridge Commons and Woods Site of Special Scientific Interest (SSSI)

- 1.1.6. Ashridge Commons and Woods SSSI broadly corresponds with the extent of Ashridge Estate, of which the National Trust are majority landowners. Approximately 70% of the designated area is located in Dacorum, with the remainder located in Buckinghamshire.
- 1.1.7. Ashridge Estate is an extremely popular site and attracts a wide variety of interest due to the mix of:
  - Ashridge House<sup>1</sup>: a historic, grade 1 Listed Building set in 190 acres of landscaped gardens, parts of which are open to the public;
  - Ashridge Park: parkland and woodland designated a grade II\* registered park and garden (National Trust are major landowners of the park);
  - Multiple walking/cycling routes and bridleways;
  - Its attractive setting within the Chilterns AONB; Extensive Ancient Woodland (c.140 hectares, in addition to the woodland within the SSSIs);
  - Other heritage assets, including 12 Scheduled Monuments. The Estate has considerable non-designated archaeology recording the evolution of the landscape prior to creation of the designed landscape park as well as assets which have survived from the WWII-era; and
  - the entire estate being freely accessible to the public and a substantial portion designated as 'common land' or 'access land' under the Countryside and Rights of Way Act 2000.

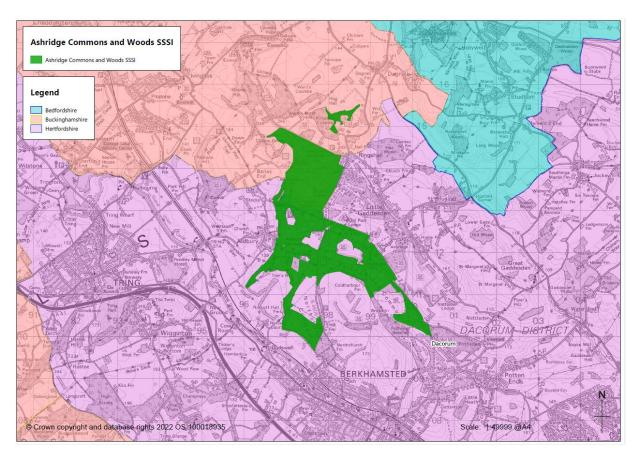


Figure 2: The extent of Ashridge Commons and Woods SSSI

## 1.2. Purpose and scope of the document

- 1.2.1. This document sets out a mitigation strategy to avoid adverse public access and disturbance impacts from development on the integrity of the Chilterns Beechwoods SAC at Ashridge Commons and Woods Site of Special Scientific Interest (SSSI).
- 1.2.2. **Part A** of this document provides common guidance for the planning areas of Dacorum Borough Council, Buckinghamshire Council, Central Bedfordshire Council and St. Albans City and District Council. More specifically it relates to land within and on the edge of the 12.6 kilometre zone of influence that extends from Ashridge Commons and Woods SSSI.
- 1.2.3. **Part B** of this document provides further guidance that is specific to each of the authorities.
- 1.2.2 This document is informed by the existing report 'Visitor survey, recreational impact assessment and mitigation requirements for the Chilterns Beechwoods SAC' that was prepared by Footprint Ecology for Dacorum Borough Council and published in March 2022.

## 1.3. Legislation and Strategic policy framework

**Habitats Regulations** 

- 1.3.1. The designation, protection and restoration of European sites is embedded in the Conservation of Habitats and Species Regulations 2017, as amended, the 'Habitats Regulations'. Importantly, the most recent amendments (the Conservation of Habitats and Species (amendment) (EU Exit) Regulations 2019<sup>2</sup>) take account of the UKs departure from the EU.
- 1.3.2. The Habitats Regulations require that any application for development or a strategic plan or policy that is likely to significantly affect a European site is subject to an Appropriate Assessment of the implications of the proposal for the site's conservation objectives.
- 1.3.3. The planning authority must ensure that a plan or project, including planning applications, will not have a negative effect on the integrity of the site, alone or in combination with other plans or projects. The planning authority must take account of any conditions or restrictions (including avoidance and mitigation measures) that would ensure no adverse effect, before granting permission or adopting a plan or policy.

National Planning Policy Framework (Updated 2021)

1.3.4. Para. 182 of the National Planning Policy framework states the following:

"The presumption in favour of sustainable development does not apply where the plan or project is likely to have a significant effect on a habitats site (either alone or in combination with other plans or projects), unless an Appropriate Assessment has concluded that the plan or project will not adversely affect the integrity of thehabitats site."

## 1.4. Partnership working and spatial area covered by this guidance

- 1.4.1. This document has been prepared through joint working between Dacorum Borough Council, Buckinghamshire Council, Central Bedfordshire Council and St. Albans City and District Council. The authorities have worked closely with Natural England in developing the guidance contained within this document, and with the National Trust on identifying the measures necessary to ensure compliance with the Habitats Regulations at Ashridge Commons and Woods SSSI.
- 1.4.2. The guidance applies to Ashridge Commons and Woods SSSI and a broader geographic area that extends 12.6 kilometres from this designated area. This is commonly referred to as the "Zone of Influence". Further information on the geographic extent of this is presented in Sections 2 and 3 of this document.

## 1.5. Strategic Environmental Appraisal of this Mitigation Strategy

1.5.1. The European Union Directive 2001/42/EC1 (Strategic Environmental Assessment Directive) applies to a wide range of public plans and programmes on land use, energy,

<sup>&</sup>lt;sup>2</sup> The amending regulations generally seek to retain the requirements of the 2017 Regulations but with adjustments for the UK's exit from the European Union. Regulation 4 confirms that the interpretation of these Regulations as they had effect, or any guidance as it applied, before exit day, shall continue to do so.

waste, agriculture, transport and more (see Article 3(2) of the Directive for other plan or programme types). The objective of the Strategic Environment Assessment (Strategic Environmental Assessment) procedure can be summarised as follows: "the objective of this Directive is to provide for a high level of protection of the environment and to contribute to the integration of environmental considerations into the preparation and adoption of plans and programmes with a view to promoting sustainable development".

- 1.5.2. Under Article 3(3) and 3(4) of the Strategic Environmental Assessment Directive, Strategic Environmental Assessment is not required for plans and programmes which "determine the use of small areas at a local level" or which only propose "minor modifications to plans and programmes", except where the plan or programme is determined to be likely to have a significant environmental effect.
- 1.5.3. Dacorum Borough Council, acting on behalf of the partner authorities, are undertaking a Strategic Environmental Assessment Screening of this document. The three statutory consultees (Natural England, the Environment Agency, and Historic England) will be consulted shortly (under Regulation 9 of the Strategic Environmental Assessment Screening determination). The consultation responses will be taken account of in this document.
- 1.5.4. The Councils have concluded that this document is not likely to have a significant environmental effect and accordingly will not require a Strategic Environmental Assessment. The main reasons for this conclusion are as follows:
  - The document expands on policies and principles set out in the National Planning Policy Framework (NPPF) and relevant adopted policies set out in the respective development plan documents for Dacorum Borough Council, Buckinghamshire Council, Central Bedfordshire Council and St. Albans City and District Council; and
  - The document does not present any policies, and serves only to provide greater clarity about the Council's expectations in relation to existing policies within existing development plan documents.

## 1.6. Habitats Regulations Assessment of this Mitigation Strategy

- 1.6.1. The application of Habitats Regulations Assessment to land-use plans is a requirement of the Conservation of Habitats and Species Regulations 2017 (as amended), the UK's transposition of European Directive 92/43/EEC on the conservation of natural habitats and of wild fauna and flora (the Habitats Directive). Habitats Regulations Assessment applies to plans and projects, including all Local Development Documents in England and Wales.
- 1.6.2. Under Article 6(3) of the Habitats Directive, Competent Authorities have a duty to ensure that all the activities they regulate have no adverse effect on the integrity of the national sites network<sup>3</sup>. The competent authorities (in this instance Dacorum Borough Council, Buckinghamshire Council, Central Bedfordshire Council and St. Albans City and District Council) must assess the possible effects of a plan or project on the national sites network through a Habitats Regulations Assessment.

<sup>&</sup>lt;sup>3</sup> Following the United Kingdom's withdrawal from the European Union, the national sites network replaces the Natura 2000 ecological network.

- 1.6.3. This process must identify any likely significant effects on a National site which may arise, either alone or in combination with other plans and projects in view of the site's conservation objective. Where likely significant effects are identified then the plan or project must be subject to an Appropriate Assessment. As part of the Appropriate Assessment, the adoption of mitigation measures may be considered to mitigate adverse impacts on site integrity.
- 1.6.4. Dacorum Borough Council, acting on behalf of the partner authorities, undertook a Habitats Regulations Assessment of this document. Natural England, the environment Agency and Historic England will be consulted shortly on a HRA Screening Report.

#### 2. BACKGROUND: THE EVIDENCE OF EXISTING RECREATIONAL PRESSURE AT THE SAC

## 2.1. Recreational Use of Ashridge Commons and Woods SSSI

2.1.1. Ashridge Commons and Woods is almost entirely publicly accessible; only the northern part of Ashridge Commons and Woods SSSI (Ringshall Coppice) has no public access. Ashridge Commons and Woods is managed for its conservation and recreation value and is used for a range of outdoor activities including walking, dog walking and cycling.

#### Visitor surveying

- 2.1.2. 'Visitor survey, recreational impact assessment and mitigation requirements for the Chilterns Beechwoods SAC' summarise visitor trends for the site. The surveys recorded an average of around 318 parked cars at Ashridge Commons and Woods SSSI. These counts indicated potentially around 4,700 people per day on average visiting Ashridge Commons and Woods SSSI during the summer. This roughly equates to 1.7 million visitors to the site each year.
- 2.1.3. The visitor surveys included 951 interviews with 97% of interviewees visiting directly from home, 2% visiting whilst on holiday and 1% were staying locally with friends/family. The most common activity undertaken was dog walking which accounted for almost half of all interviewees. This was closely followed by walking with less frequent activities including jogging/running and cycling.
- 2.1.4. The reason that most interviewees gave for visiting the Chilterns Beechwoods SAC at Ashridge was that it was close to home (22% of interviewees). At six of the ten locations surveyed at the site, in excess of 95% of interviewees arrived by car. Travelling by car was also high at the other locations, however higher rates of visitors by foot (20-30%) were evident at Northchurch Common, Aldbury and Norcott Hill.
- 2.1.5. Visitors typically spent around 1.5 hours on site, with some variation between survey locations and time of year. Routes walked on site were typically (median) around 3.0km.
- 2.1.6. The median distance between the interview location and the home postcode for those that travelled from home that day was 5.7km, with 75% living within 12.6km of Ashridge.
- 2.1.7. A survey of visitor parking was also undertaken at Ashridge. It was determined that Monument Drive accounts for 60% of all vehicles at car parks within 500 metres of Ashridge Commons and Woods SSSI. It was also concluded that the number of cars was generally 40% more at weekends than during the week.

## 2.2. Impacts from recreation

2.2.1. Recreation has a range of impacts on the SAC qualifying features. The impacts from recreation use at the site are summarised in Table 1.

Table 1: Summary of recreation impact pathways for the Chilterns Beechwoods SAC at Ashridge Commons and Woods SSSI.

Type of impact	Impact	Relevant activities	Further details
	Vegetation wear	All	Results in changes to vegetation composition, loss of species and structure
	Soil compaction	All	Health implications for trees through reduced water uptake, root damage i.e. verge parking
Damage	Erosion	All	Soil loss and can include wear of historic environment features such as wood banks which add to the biodiversity importance
	Removal of deadwood	Den building	Implications for invertebrates
	Vandalism	Anti-social behaviour	Can include graffiti, damage to signs, infrastructure etc.
	Dog fouling	Dog walking	Resulting in eutrophication. Urine and faeces an issue.
Contamination	Litter	All	Risk of contamination depending on composition
	Invasive species	All	Can be spread on clothes, fur and even deliberately
Fire	Increased fire incidence	Barbeques, camp fires, arson, cigarettes	Risks from a range of activities, with scope for major incident
	Harvesting	Fungi harvesting/wild food collection	
	Damage to visitor infrastructure	All	Detracts staff time from conservation management
Other	Challenges to achieving grazing	All	Ability to graze sites can be compromised by high levels of access through conflicts between users
	Changes to public perception	All	Access results in demand for visitor infrastructure and opposition from established visitors to changes in site management

## 2.3. Ecological Impacts and the Need for Mitigation

- 2.3.1. Current impacts and future risk from recreation impacts are primarily focussed at Ashridge Estate, where visitor pressure is highest. Ecological surveys were undertaken in 2021 by Footprint Ecology across the whole of the site.
- 2.3.2. These surveys recorded substantial evidence of recreational impacts throughout Ashridge and were severe in some 'hot spot' areas. Impacts were particularly intense in the central areas north and south of Monument Drive and also at Northchurch Common.
- 2.3.3. Just under 500 incidences of recreational damage were recorded. Damage through trampling was the most widespread impact, with widened paths and widespread incidence

- of bare compacted and sometimes churned ground with some path junctions now supporting extensive areas of poached ground.
- 2.3.4. In many areas, but particularly the narrower desire lines through wooded areas, trampling had resulted in the exposure of tree roots (including those of veteran trees) and damage to tree roots.
- 2.3.5. Other issues included widespread den building and damage from bikes. Eutrophication from dog fouling was widespread and a number of campfires/barbeque remains were noted.

Detailed information on the ecological impacts recorded at Ashridge Commons and Woods SSSI are set out in **Section 3** of the Footprint Ecology Report "Visitor survey, recreation impact assessment and mitigation requirements for the Chilterns Beechwoods SAC" which was published in March 2022.

Click here for the <u>High resolution version</u>

Click here for the **Low Resolution version** 



Figure 3: Examples of recreation impacts at Ashridge Commons and Woods. Verge parking image courtesy of National Trust, all other images by Footprint Ecology.

- 2.3.6. The National Trust have instigated a range of measures at the site already, these include:
  - Logs to minimise and control levels of verge parking along the public highway;
  - Demarcation of parking bays along Monument Drive;
  - Signs asking visitors to remain on paths, shut gates etc at key locations to react to current damage;
  - Path edging, dead hedging etc. to contain access;

- Social media posts when Monument Drive is closed due to volumes of visitors on site or to educate the public i.e. highlight important features on the site;
- Ranger presence;
- Improved education via the visitor centre; and
- Automated counters to count vehicles at selected locations.
- 2.3.7. Despite these measures, impacts are widespread and recreation pressure is impacting the integrity of the site. On the basis of the evidence as summarised in the earlier sections of this strategy, housing growth will result in further damage to the Chilterns Beechwoods SAC.
- 2.3.8. Additional recreation activity may make any measures to address and resolve current impacts more difficult. Natural England has advised that the cumulative effects of housing growth will therefore have a likely significant effect and mitigation measures are necessary to ensure adverse effects on integrity can be ruled out.
- 2.3.9. For this reason, avoidance or mitigation measures are required for new residential development and some other forms of development within a Zone of Influence (ZoI) around the Chilterns Beechwoods SAC at Ashridge Commons and Woods SSSI. Further guidance on this is set out in the next section of this strategy.

#### 3. STRATEGIC GUIDANCE FOR DEVELOPERS AND LANDOWNERS

## 3.1. Overview of the Habitats Regulations Assessment

- 3.1.1. The Habitats Regulations Assessment applies to plans or projects which are likely to have a significant effect on a National site (either alone or in combination with other plans or projects), and / or not directly connected with or necessary to the management of that site.
- 3.1.2. There is no set methodology or specification for carrying out and recording the outcomes of the assessment process. The Habitats Regulations Assessment Handbook, produced by David Tyldesley Associates (referred to hereafter as the 'DTA Handbook'), provides an industry recognised good practice approach to the Habitats Regulations Assessment.
- 3.1.3. The DTA Handbook<sup>4</sup> has been used to prepare this strategy, alongside reference to Government Guidance on Appropriate Assessment. The DTA Handbook is used by Natural England, the Government's statutory nature conservation organisation and is widely considered to be an appropriate basis for the Habitats Regulations Assessment of plans and projects.
- 3.1.4. Having regard to the above, the process of the Habitats Regulations Assessment is summarised in four key stages as follows:
  - Stage 1. Screening: Screening to determine if the plan or project would be likely to have a significant effect on a protected site. This stage comprises the identification of potential effects associated with a plan or project on protected sites and an assessment of the likely significance of these effects.
  - Stage 2. Appropriate Assessment and the 'Integrity Test': Assessment to ascertain
    whether or not the plan or project would have a significant adverse effect on the integrity
    of any protected site to be made by the Competent Authority. This stage comprises an
    impact assessment and evaluation in view of a protected site's conservation objectives.
    Where adverse impacts on site integrity are identified, consideration is given to alternative
    options and mitigation measures which are tested.
  - Stage 3. Alternative solutions: Deciding whether there are alternative solutions which would avoid or have a lesser effect on a protected site.
  - Stage 4. Imperative reasons of overriding public interest and compensatory measures: Considering imperative reasons of overriding public interest and securing compensatory measures.
- 3.1.5. This section provides practical guidance and makes clear the process that the authorities will follow for the first two stages of the Habitats Regulations Assessment, namely "Screening" and the "Appropriate Assessment". If the guidance is followed, then the legal requirements of the Habitats Regulations will be satisfied for the significant majority of applications which are affected.

15

<sup>&</sup>lt;sup>4</sup> Tyldesley, D., and Chapman, C. (2013) The Habitats Regulations Assessment Handbook (September) (2013) edition UK: DTA Publications Limited. Available at: www.dtapublications.co.uk

## 3.2. Stage 1: Screening Proposals

- 3.2.1. The purpose of the screening stage is to determine which plans and projects have the potential to negatively impact upon the protected site at Ashridge as a result of increased recreational pressure and disturbance.
- 3.2.2. The key objective of this stage is to determine if a proposal is "screened in" or "screened out". If following stage 1 a proposal is "screened in", then it must proceed to stage 2 and be subject to Appropriate Assessment.
- 3.2.3. If a proposal is "screened out", then it is considered unlikely to give rise to negative impacts at Ashridge due to recreational pressure and disturbance. It does not need to proceed to stage 2 (Appropriate Assessment) and can be progressed as normal.
- 3.2.4. There are a number of factors that we will consider as part of the screening process when a proposal is submitted and these are presented in turn below. These factors are informed by the background evidence set out in Section 2 of this document, and importantly considers the potential for in-combination effects with other plans and projects.

### Buffer Zones and the Location of Development – 12.6 kilometre Zone of Influence

- 3.2.5. The recreational 'Zone of Influence' is an area across which 75% of people will travel to use a designated site for recreational purposes. The process for establishing this zone is calculated using an industry standard approach and informed by the visitor survey data presented in Section 2 of this document.
- 3.2.6. Based on the evidence gathered to date, a Zone of Influence extending from 500 metres from the edge of the Ashridge Commons and Woods SSSI to 12.6 kilometres from the edge of the same SSSI. Within this zone, new growth will likely result in an increase in visitors and use of those sites. This results in increasing recreational disturbance and adversely affect the species and habitats of the protected sites.
- 3.2.7. The Zone of Influence applies to the whole of Dacorum Borough Council, and some land within the administrative area of Buckinghamshire Council, Central Bedfordshire Council and St. Albans City and District Council.
- 3.2.8. The Zone of Influence is based on evidence gathered from visitor surveys at the site in 2021 which demonstrates that 75% of all visitors to the site fall within that zone. The map on the following page presents this zone.

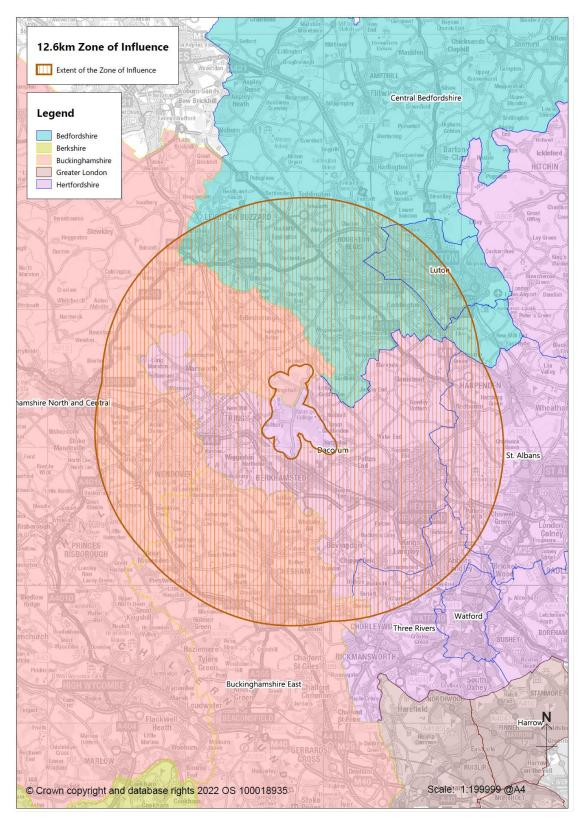


Figure 4: Map showing the defined 500 metre - 12.6km Zone of Influence

An interactive map with more detail on the extent of the 12.6 kilometre Zone of Influence is available to view online using the following link:

http://dacorumbc.maps.arcgis.com/apps/instant/lookup/index.html?appid=a59b90f9d66f44828d80 2b867e6c4276

## <u>Buffer Zones and the Location of Development – 500 metre Avoidance Zone</u>

- 3.2.9. Based on the evidence gathered to date, a 500 metre 'Avoidance Zone' is established for residential development around Ashridge Commons and Woods SSSI. Within the zone there is a presumption against development, i.e. ensuring no increase in the number of dwellings there.
- 3.2.10. The 500 metre 'Avoidance Zone' applies only to land within the administrative area of Dacorum Borough Council and Buckinghamshire Council (North and Central).
- 3.2.11. There is a heightened risk to designated sites (such as the Chilterns Beechwoods SAC) from development in such close proximity to them. Recreational use is much higher from homes that are in easy walking distance of the site, and it is considered very difficult to deflect such access with alternative greenspace.
- 3.2.12. Fire risk, fly-tipping, light and noise and other urban effects are also more acute close to their boundary. Furthermore, mitigation approaches, such as access management and warden control, are less effective. The map on the following page presents the 500 metre Avoidance Zone.
- 3.2.13. The extent of the 12.6 kilometre Zone of Influence and 500 metre Avoidance Zone may change through future reviews of the evidence base and this strategy.

<u>Buffer Zones and the Location of Development – Proposals that are partly located within a zone</u>

- 3.2.14. Where a proposal partly falls within the Zone of Influence or 500 metre Avoidance Zone, only the affected development that is located wholly within the boundary of zone will be screened in.
- 3.2.15. As an example, there is a development proposal for five new dwellings and two of these dwellings are to be built on land within the defined zone, only those two dwellings will be screened in and subject to stage 2 (Appropriate Assessment). The remainder will be screened out.

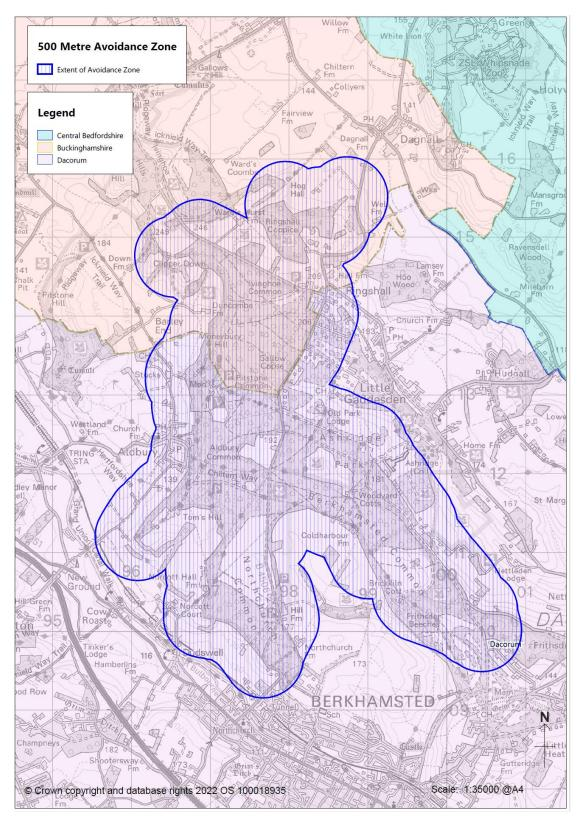


Figure 5: Map showing the defined 500 metre Avoidance Zone

An interactive map with more detail on the extent of the 500 metre avoidance zone is available to view online using the following link:

 $\frac{http://dacorumbc.maps.arcgis.com/apps/instant/lookup/index.html?appid=a59b90f9d66f44828d80}{2b867e6c4276}$ 

## Types of development proposals affected

- 3.2.16. All proposals which seek to deliver a net increase in residential dwellings and are located within the 500 metres Avoidance Zone or the wider Zone of Influence will be screened in and subject to stage 2 (Appropriate Assessment). These include proposals for mixed use schemes that include net new residential dwellings as part of a wider development.
- 3.2.17. Affected proposals are then subject to what is known as 'Appropriate Assessment', which is led by the competent authority. More information on what needs to be considered for the Appropriate Assessment stage is set out in Section 3.3 of this Document.
- 3.2.18. There are other forms of development which may cause additional harm and these will be considered on a case by case basis. Table 2 below presents types of development likely to be affected within the zones, highlighting which are likely to be screened in and therefore subject to stage 2 (Appropriate Assessment):

**Table 2: Development Types** 

Lies Type /Class	Screening De	etermination		
Use Type/Class	500m Avoidance Zone	Zone of Influence		
Dwelling Houses (C3)  Any net new additional dwellings	Screened In	Screened In		
Dwelling Houses (C3) Extension or residential 'Granny' annexe	Case by Case Depends if it functions as a separate unit to the main dwelling.	Case by Case Depends if it functions as a separate unit to the main dwelling.		
Dwelling Houses (C3) Replacement dwellings	Screened Out	Screened Out		
Residential Institutions (C2/C2A)  Accommodation and care to people in need of care, including Nursing Homes, hospitals and secure institutions	Case by Case  Depends on the type of scheme proposed, the level of mobility of residents and potential for parking to be used by visitors to the SAC.	Case by Case  Depends on the type of scheme proposed, the level of mobility of residents and potential for parking to be used by visitors to the SAC.		
Residential Institutions (C2) School, college or training centre	Case by Case  Depends on the type of scheme and its functional relationship to the SAC	Screened Out		
Hotels (C1) A hotel, boarding or guest house	Case by Case  Depends on offer and type  of users expected	Case by Case  Depends on offer and type  of users expected		
House in Multiple Occupation (C4 / Sui Generis)  This also includes managed student accommodation.	Screened In	Screened In		
Holiday Dwellings (Sui Generis)  Self-contained holiday accommodation, caravan and touring holiday accommodation	Screened In	Case by Case  Depends on offer and type  of users expected		
Gypsy and Traveller Pitches (Sui Generis)  Net new pitches that are either temporary or permanent.	Screened In	Screened In		
Residential Boat Moorings ( )	Screened In	Screened In		
Café/Shop/Visitor Centre/Museum ( )	Case by Case  Depends on offer and type  of users expected	Screened Out		

- 3.2.19. It is important to note that the table above is not definitive. While it may be considered that the majority of affected development proposals within the 500 metres Avoidance Zone are unlikely to receive planning permission, there may be exceptions cases where development could be allowed.
- 3.2.20. Equally, there may be situations where some forms of development are considered to be screened out above, but may give rise to increased visitor pressures at Ashridge Commons and Woods SSSI. This may be due to their scale, location (within the wider Zone of Influence) and particular details. Such situations are likely to be rare. If there is uncertainty, applicants are encouraged to seek early engagement with the respective Council or with Natural England.

#### Application types - General

- 3.2.21. There are many avenues available for applicants to obtain permission for new development. Proposals will be 'screened' at the earliest stage in the planning process for their potential to impact upon the Chilterns Beechwoods SAC at Ashridge Commons and Woods SSSI.
- 3.2.22. The publication of the evidence demonstrating harm to the site in March 2022 resulted in an immediate halt in the determining of applications for those affected development types listed above. This included some applications which had already received permission but which require subsequent applications to be submitted, such as applications for reserved matters and those seeking to discharge conditions.
- 3.2.23. An affected development, once it has been screened-in and the Appropriate Assessment has demonstrated the risk of harm at Ashridge Commons and Woods SSSI can be mitigated (or avoided), may be granted permission. If the development is permitted and the necessary mitigation and/or contributions are secured, any related application (such as the discharging of conditions or reserved matters) can be screened out provided no further material amendments are made.
- 3.2.24. The following section presents guidance on how the Councils will approach different types of applications submitted.

## <u>Application types – Full and Outline Planning Applications</u>

3.2.25. All full and outline planning applications will be screened by the Competent Authority based on the location of the scheme and type of development proposed. All applications that are screened in must be subject to stage 2 (Appropriate Assessment).

## <u>Application types – Prior Approvals / Permitted Development</u>

3.2.26. Applications for Prior Approval/Permission in Principle will be screened in a similar manner to full and outline planning applications. Where such applications are acceptable, these will be granted<sup>5</sup>. When this occurs, an informative must be added to the grant of

<sup>&</sup>lt;sup>5</sup> The decision to grant is subject to other material planning considerations.

permission requiring the applicant to satisfy stage 2 (Appropriate Assessment) prior to commencement of works, if it has not been demonstrated already.

<u>Post-permission application types – Reserved Matters, Discharge of Conditions, Non-Material Amendments and Removal/variation of conditions.</u>

- 3.2.27. These applications will be subject to screening if the affected development has not already been subject to this process at an earlier stage and/or suitable mitigation or avoidance measures have not been secured. This will normally apply to permissions granted prior to 14 March 2022.
- 3.2.28. **Planning conditions** have an important role in ensuring the delivery of high quality schemes. They are most often used to enable development to proceed (i.e. the grant of permission), where it would otherwise have been necessary to refuse planning permission.
- 3.2.29. Case law<sup>6</sup> has determined that where applications for the discharge, removal or variation of planning conditions *may* be 'screened in', the case officer will need to undertake an exercise to determine if the condition "goes to the heart of the planning permission". With this the case officer will determine whether the condition is an implementing one and the details are fundamental to the acceptability of the site.
- 3.2.30. The nature and wording of conditions vary greatly as no two applications are ever the same. Many require further evidence or documentation to be submitted and agreed with the relevant authority in order for development to be considered acceptable.
- 3.2.31. Applications for **minor material amendments (under section 73)** *may* be screened in if the affected proposal was not implemented prior to 14 March 2022. This includes circumstances where the original permission has fully discharged its conditions. Evidence would be required to demonstrate implementation prior to that date.

## Application types not affected

- 3.2.32. The following application types will be screened out as they have no bearing on recreational pressures at Ashridge Commons and Woods SSSI.
  - Lawful Development Certificates<sup>7</sup>
  - Householder applications
  - Demolition
  - Advertisements
  - Works to trees

## **Pre-application Advice**

<sup>&</sup>lt;sup>6</sup> There are a number of cases relevant to this matter, including: Whitley & Sons v Secretary of State for Wales (1992) 64 P&CR 296; R (Hart Aggregates Ltd) v Hartlepool Borough Council [2005] EWHC 840 (Admin); Bedford Borough Council v The Secretary of State for Communities and Local Government and Aleksander Stanislaw Murzyn [2008] EWHC 2304 (Admin); Greyfort Properties Ltd v SSCLG [2011] EWCA Civ 908; and R (Howell) v Waveney District Council [2018] EWHC 3388

<sup>&</sup>lt;sup>7</sup> There may be some very limited circumstances where lawful development certificates may be screened in.

- 3.2.33. As no decision is provided through this service, such advice is not subject to the Habitats Regulations and therefore are not screened in. The pre-application advice service can assist a prospective applicant in better understanding the likely impacts that a proposed development may have on the Chilterns Beechwoods SAC at Ashridge Commons and Woods SSSI. This may be the case for more complex applications or where it is felt that a proposed scheme *could* be screened in, having regard to the type of development proposed (see Table 2).
- 3.2.34. Any proposal that is screened in and is required to be subject to Stage 2: Appropriate Assessment is considered to be "qualifying development".

#### 3.3. Stage 2: An Appropriate Assessment of Proposals

- 3.3.1. As set out in the previous section, all qualifying development must be subject to what is known as "Appropriate Assessment". This stage seeks to understand the impacts that development will have, alone or in combination with other plans and projects, and where possible identify measures to avoid/mitigate these likely effects.
- 3.3.2. This process is led by the respective Council to which the proposal relates, having regard to the particular merits of the proposal and evidence submitted.
- 3.3.3. The National Planning Practice Guidance<sup>8</sup> sets out in more detail what an Appropriate Assessment should contain. Importantly, it states the following:

An Appropriate Assessment must contain complete, precise and definitive findings and conclusions to ensure that there is no reasonable scientific doubt as to the effects of the proposed plan or project. The competent authority [e.g. the local planning authority] will require the applicant to provide such information as may reasonably be required to undertake the assessment.

An Appropriate Assessment must consider the indirect effects on the designated features and conservation objectives, including the following principles:

- an Appropriate Assessment must catalogue the entirety of habitat types and species for which a site is protected.
- an Appropriate Assessment must identify and examine the implications of the
  proposed plan or project for the designated features present on that site, including for
  the typical species of designated habitats as well as the implications for habitat types
  and species present outside the boundaries of that site and functionally linked; insofar
  as those implications are liable to affect the conservation objectives of the site.
- where the competent authority rejects the findings in a scientific expert opinion recommending additional information, the Appropriate Assessment must include an explicit and detailed statement of reasons which is capable of dispelling all reasonable scientific doubt on the effects of the proposal on the site.

<sup>&</sup>lt;sup>8</sup> The full guidance on Appropriate Assessments is available to view online at <a href="https://www.gov.uk/guidance/appropriate-assessment#what-must-an-appropriate-assessment-contain">https://www.gov.uk/guidance/appropriate-assessment#what-must-an-appropriate-assessment-contain</a>

a competent authority [e.g. a local planning authority] is permitted to grant a plan or
project consent which leaves the applicant free to determine subsequently certain
parameters relating to the construction phase, only if that authority is certain that the
consent includes conditions that are strict enough to guarantee that those parameters
will not adversely affect the integrity of the site.

In the light of this the competent authority must determine whether the proposal will not adversely affect the integrity of the site(s) [e.g. the Chilterns Beechwoods SAC]. The integrity of a site is the coherence of its ecological structure and function, across its whole area, that enables it to sustain the habitat, complex of habitats and/or the levels of populations of the species for which it was designated.

- 3.3.4. In light of the evidence gathered by Footprint Ecology for Ashridge Commons and Woods SSSI and presented in Section 2 of this document, all qualifying development has the potential to adversely affect the integrity of the site, either alone or in combination with other proposals within the 500 metre Avoidance Zone and the wider 12.6km Zone of Influence. For this reason, such proposals are subject to Appropriate Assessment.
- 3.3.5. Mitigation and avoidance measures are therefore required for Ashridge Commons and Woods SSSI. The core objective of these measures are to:
  - Deflect visitors away from the site so that qualifying development does not result in a proportionate increase in access to the site, by providing alternative options;
  - Better manage visitor distribution and numbers within the SAC (and ideally wider area) to reduce pressures in certain areas;
  - Reduce impacts of recreation by influencing visitors to change their damaging behaviours (e.g. verge parking, dogs off-lead, barbeques, straying from marked paths and trampling flora);
  - Reduce impacts of recreation within the site by protecting sensitive features (veteran trees, future veterans, vegetation communities) and increasing the resilience of the site (e.g. to impacts of climate change which can exacerbate recreation impacts).
- 3.3.6. Where qualifying development is located within the 500 metre Avoidance Zone, Natural England has advised that there is a presumption against such development being granted as it is unlikely that any mitigation or avoidance measures would be effective. Sufficient evidence needs to be produced by the applicant to demonstrate how their scheme would not result in a net increase in visitors to Ashridge Commons and Woods SSSI. This will be taken into account as part of the Appropriate Assessment undertaken by the Council.
- 3.3.7. Where qualifying development is located within the wider 500 metre 12.6km Zone of Influence, Natural England has advised that these can be sufficiently mitigated (or avoided) through measures set out in this strategy.
- 3.3.8. These measures comprise of two separate elements that all proposals will be expected to contribute towards or directly deliver and are considered in turn below:
  - Strategic Access Management and Monitoring ('SAMMS') involving access management and engagement work wholly within the boundary of the SAC.

• Suitable Alternative Natural Greenspace ('SANG') involving the provision of alternative recreation opportunities away from the SAC.

## 3.4. Strategic Access Management and Monitoring Strategy (SAMMS)

#### **Key Principles**

- 3.4.1. The intention of the Strategic Access Management and Monitoring Strategy is to directly manage and avoid impacts at its source and to better educate those visiting the Chilterns Beechwoods SAC at Ashridge Commons and Woods SSSI.
- 3.4.2. These measures are in addition to the regular habitat management of the site, which is also undertaken by the National Trust. Since the publication of evidence by Footprint Ecology which demonstrate harm to the integrity of the site, the National Trust have enhanced measures of their own across the site. These do not form part of the cost of SAMMs, which solely relate to predicted harm arising from future growth in the Zone of Influence.

#### Overall Cost of SAMMS

- 3.4.3. The Strategic Access Management and Monitoring Strategy is set out in Appendix A. The table provides a description and cost of the projects. These costs cover a period of at least 80 years from 2022. Each of these projects are costed on the best available information and evidence in consultation with the National Trust who manage the majority of the designated site.
- 3.4.4. The projects detailed in Appendix A have been designed to mitigate the likely scale of development that will come forward within the 12.6 kilometres Zone of Influence.

  Strategic Access Management and Monitoring Strategy projects will be subject to regular review to ensure that they remain fit for purpose.

## 3.4.5. The total cost of Strategic Access Management and Monitoring is £18,275,510

## Apportionment of Cost to each Authority

3.4.6. The total cost of SAMMS is to be apportioned between the four authorities as follows:

Table 3: Apportionment of SAMMS to each authority

Council (Administrative Area)	SAMMS apportionment	Cost per dwelling
Dacorum Borough Council	£9,420,290	£913.88 per dwelling
Central Bedfordshire Council	£1,626,536	£182.49 per dwelling
St. Albans City and District Council	£212,123	£828.61 per dwelling
Buckinghamshire Council (North and Central)	£6,998,025	£566.23 per dwelling
Buckinghamshire Council (East)	£18,536	£87.03 per dwelling

3.4.7. All qualifying development is required to make proportionate contributions towards SAMMS, based on the scale and type of development proposed.

## 3.5. Suitable Alternative Natural Greenspace (SANG)

#### **Key Principles**

- 3.5.1. Suitable Alternative Natural Greenspace, or "SANG", is the term given to greenspaces that are created or enhanced with the specific purpose of absorbing recreation pressure that would otherwise occur at National Sites, such as Ashridge Commons and Woods SSSI. New SANGs can be created, or existing greenspaces enhanced to create a SANG, in order to absorb the level of additional recreation pressure associated with new development.
- 3.5.2. SANG projects dovetail with SAMMS in that they provide additional space for recreation and provide attractive alternatives for people who may otherwise choose to visit Ashridge Commons and Woods SSSI. With SAMMS, visitors will become more aware of their impacts and access to Ashridge better managed. Over time the emphasis for recreation use will shift to other sites enhanced for recreation, such as SANG.

## Guidance on securing SANG as part of new Development

- 3.5.3. All qualifying development must contribute towards either a) a new (bespoke) SANG or b) contribute towards Strategic SANG projects elsewhere. This is in addition to the necessary SAMMS contributions as set out in the previous section.
- 3.5.4. The identification of new (bespoke) SANG will need to be agreed with the Competent Authority and/or Natural England who will subject it to Appropriate Assessment. The following is required to support this proposal:
  - 1: A Management Plan setting out the projects and interventions required to deliver the SANG.
  - 2: An agreement with the landowner that the SANG will be secured for a minimum period of 80 years.
  - 3: If the candidate SANG is already accessible to the public, visitor surveys are likely to be required to determine the capacity of the candidate SANG to accommodate an uplift in visitor numbers.
- 3.5.5. SANG needs to be delivered ahead of occupation of any affected development that is directly linked to it. For larger scale SANG, delivery can be phased in a proportionate manner alongside new development, reflecting the short, medium and longer term projects and interventions as outlined in the accompanying Management Plan.
- 3.5.6. Part B of this document sets out the details of how SANG will be secured for Dacorum Council.

### Scale of SANG

- 3.5.7. SANG will be provided at a rate of eight hectares per 1,000 new residents; this is equivalent to 0.0192ha per dwelling.
- 3.5.8. SANG needs to be of a scale for it to function properly as a space.
- 3.5.9. Formal open spaces such as sports grounds, playing fields or some children's play areas (i.e. those not constructed from natural materials, such as wood) are unlikely to meet the criteria for SANG. If such features are present, they should not be counted towards the overall area of SANG.

## Catchment of SANG

- 3.5.10. The catchment of SANG will depend on their particular characteristics and location, and also their location within a wider green infrastructure network. As a guide:
  - i) SANG of 2-12ha will have a catchment of 2km
  - ii) SANG of 12-20ha will have a catchment of 4km
  - iii) SANG of 20ha+ will have a catchment of 5km
- 3.5.11. Any development seeking to deliver 10 or more net new residential dwellings (or equivalent) must be located within (or on the edge of) the catchment of a SANG project. That SANG must have existing capacity, and meets any further criteria necessary to accommodate the proposed scheme.
- 3.5.12. Smaller development proposals for up to 9 net new residential dwellings (or equivalent) are not restricted to catchment areas for SANG. If such a development is not within the catchment area of a SANG with sufficient capacity, it can contribute towards an existing SANG elsewhere.
- 3.5.13. Strategic SANG sites will serve developments within the administrative area of that SANG. For example, a SANG in Dacorum will serve proposals in Dacorum, unless an agreement has been made with a neighbouring authority that its capacity can be shared.

## **Guidance for Creating a Suitable SANG**

- 3.5.14. The guidance below is broken down into relevant components. They have been compiled from a variety of sources but principally from visitor surveys<sup>9</sup> undertaken across Ashridge Commons and Woods SSSI.
- 3.5.15. The core objective for SANG is to deliver an attractive space that is publicly accessible and which would likely deflect visitors, or a reasonable proportion of their trips, away from Ashridge Commons and Woods SSSI.
- 3.5.16. Candidate SANG that meet the criteria below are highly likely to be accepted by Natural England and the Competent Authority. Should a candidate SANG not meet all of the

<sup>&</sup>lt;sup>9</sup> "Visitor survey, recreational impact assessment and mitigation requirements for the Chilterns Beechwoods SAC", Footprint Ecology, March 2022. Available to view online at <a href="https://www.dacorum.gov.uk/sac">www.dacorum.gov.uk/sac</a>

criteria, then these will be assessed on a case by case basis, having regard to the particular measures proposed. Such proposals will need to demonstrate equivalent effectiveness of mitigation being provided to ensure a robust, consistent approach is followed. Any shortfall in the criteria should be offset by other complementary means, such as an elevated provision rate, size or high-quality features.

- 3.5.17. Candidate SANG that deliver a minimum 2.3km circular walk are considered a basic requirement by Natural England, although it is recognised that this is unlikely to be achieved on a small or linear site. It may be that in some specific circumstances the walk does not have to be included. Applicants should seek to meet all of the criteria listed below across a local SANG network, taking into account other sites in the nearby area.
- 3.5.18. Table 4 below presents the criteria for new SANG to offset pressures at Ashridge Commons and Woods SSSI.

Table 4: Criteria for the consideration of a site as Suitable Alternative Natural Greenspace

Paths	A minimum circular walk of 2.3-2.5 kilometres to be provided.	Expected				
	Paths easily used and well maintained but mostly unsurfaced.	Expected				
	Where parking is provided, circular path should start and finish at that location.					
	Paths should be safe, easily identifiable and kept clear of obstructions, such as scrub cover for example.					
	Information boards and/or signage at access points outlining the layout of the site and routes available to visitors.					
Parking	Parking, including for cyclists, to be provided on sites larger than four hectares, unless the site is solely intended for residents within 500 metres only.	Expected				
	Parking areas are to be easily and safely accessible by car and to be clearly sign posted.  Visitor to be able to take dogs from the parking area to the site safely off the lead					
Access	Access points to be provided based on the intended visitors of the SANG.	Expected				
	Safe access route on foot from nearest car park and/or footpath.	Expected				
	Access should be unrestricted within the site, with plenty of space for dogs to exercise freely and safely off the lead.	Expected				
Character of space	Needs to be semi-natural, or perceived as such where close to existing development.	Expected				

If the site is larger than 12 hectares, a range of habitats should be present.	Expected
No unnatural intrusions (e.g. odour from sewage treatment works, noise from busy roads).	Expected
There should be little intrusion of built structures such as dwellings, buildings, fencing (not constructed using natural materials), etc.	Expected
Naturalistic space with areas of open countryside with dense and scattered trees and shrubs.	Desirable
Gentle undulating topography. Steep slopes are likely to deter visitors.	Desirable
Focal point such as a viewpoint or monument within the site and accessible via walking routes.	Desirable
Provision of open water, however large areas of open water cannot count towards SANG capacity.	Desirable

3.5.19. The following section provides additional guidance to support the criteria listed above.

#### Paths, Roads and Tracks

- 3.5.20. SANG should aim to supply a choice of routes of around 2.3 2.5km in length with both shorter and longer routes of at least 5km as part of the choice, where space permits.
- 3.5.21. Paths have to be of a width acceptable to visitors.
- 3.5.22. Paths should be routed so that they are perceived as safe by the users, with some routes being through relatively open (visible) terrain (with no trees or scrub, or well-spaced mature trees, or wide rides with vegetation back from the path), especially those routes which are 1-3 km long.
- 3.5.23. Routes should make use of important views and vistas where possible.

## Accessibility and Parking

- 3.5.24. Most visitors to Ashridge Commons and Woods SSSI come by car and want the site to be fairly close to home. Unless SANG is provided for the sole use of a local population living within a 500-metre catchment around the site, then the availability of adequate car and cycle parking on SANG sites that are larger than four hectares is essential.
- 3.5.25. The amount and nature of parking provision should reflect the anticipated use of the site by visitors and the catchment size of the SANG. A guide to parking provision should be in the region of 1.5 spaces per hectare of SANG. Parking should be clearly signposted, easily accessed and advertised as necessary for potential visitors.

- Target groups of Visitors
- 3.5.26. This should be viewed from two perspectives, the local use of a site where it is accessed on foot from the visitor's place of residence, and a wider catchment use where it is accessed by car. Most of the visitors to Ashridge Commons and Woods SSSI come by car and therefore should be considered as a pool of users from beyond the immediate vicinity of the site. All but the smallest SANG should therefore target this type of visitor.
- 3.5.27. It is apparent from access surveys that a significant proportion of those people who visit the site on foot, also visit alternative sites on foot and so this smaller but significant group look for local sites. Where large populations are close to Ashridge Commons and Woods SSSI, the provision of SANG should be attractive to visitors on foot.
  - Buildings and other manmade infrastructure
- 3.5.28. Little or no buildings or other manmade infrastructure is found within Ashridge Commons and Woods SSSI at present apart from the provision of some surfaced tracks, car parks and facilities close to Monument Drive. Generally, an urban influence is not what people are looking for when they visit the site and many people visit because it has a naturalness about it that would be marred by such features.
- 3.5.29. However, SANG would be expected to have adequate parking with good information about the site and the routes available. Some subtle way marking would be expected for those visitors not acquainted with the layout of the site.
- 3.5.30. Other infrastructure would not be expected other than on the largest of SANG where toilets and other facilities such as a café could be provided. Such infrastructure should generally be restricted to the vicinity of parking areas where good information and signs of welcome should be the norm, though discretely placed benches or information boards along some routes would be acceptable.
  - Landscape and Vegetation
- 3.5.31. SANG do not have to contain beech woods or chalk grasslands (i.e. protected features) to provide an effective alternative to Ashridge Commons and Woods SSSI.
- 3.5.32. SANG should seek to avoid sites of high nature conservation value which are likely to be damaged by increased visitor numbers. Such damage may arise, for example, from increased disturbance, erosion, input of nutrients from dog faeces, and increased incidence of fires. Where sites of high nature conservation value are considered as SANG, the impact on their nature conservation value should be assessed and considered alongside relevant policy in the development plan. These sites may require an ecological discount of their proposed SANG area.
- 3.5.33. A semi-natural looking landscape with plenty of variation is regarded as most desirable by visitors and some paths through quite enclosed woodland scored highly. There is clearly a balance to be struck between what is regarded as an exciting landscape and a safe one and so some element of choice between the two would be highly desirable. The semi-wooded and undulating nature of most of the Ashridge Commons and Woods SSSI gives it an air of

- relative wildness, even when there are significant numbers of visitors on site. SANG should aim to reproduce this quality.
- 3.5.34. Hills do not put people off visiting a site, particularly where these are associated with good views, but steep hills are not appreciated. An undulating landscape is preferred to a flat one.
- 3.5.35. Water features, particularly ponds and lakes, act as a focus for visitors for their visit, but are not essential.

#### Networks of SANG

- 3.5.36. The use of SANG networks, including narrow linear sites and small sites of no smaller than two hectares have potential to provide effective mitigation where traditional SANG is unavailable. These SANG areas will need to be linked and/or in proximity to an already established SANG. If effectiveness can be demonstrated of small or linear SANGs working alone, then we will assess this on a case by case basis, taking in to account the site's context amongst the wider greenspace network.
- 3.5.37. The provision of longer routes within larger SANG is important in determining the effectiveness of the authorities' network of SANG as mitigation. The design of routes within sites will be critical to providing routes of sufficient length and attractiveness for mitigation purposes.
- 3.5.38. Though networks of SANG may accommodate long visitor routes and this is desirable, they should not be solely relied upon to provide long routes.

## Restrictions on usage

3.5.39. A significant proportion of visitors to Ashridge Commons and Woods SSSI use the space to exercise their dogs and so it is important that SANG allow for pet owners to let dogs run freely over a significant part of the walk. Access on SANG should be largely unrestricted, with both people and their pets being able to freely roam across significant parts of the site. This means that sites where freely roaming dogs will cause a nuisance, disturb wildlife, or where they might be in danger (from traffic or such like) should not be considered for SANG.

## Additional guidance for enhancing an existing open space to become SANG

- 3.5.40. SANG may be provided by the enhancement of existing open land, including those already accessible to the public that have a low level of use and could be enhanced to attract more visitors. The extent of enhancement and the number of extra visitors to be attracted would vary and principally relates to the existing level of visitors that use each site.
- 3.5.41. Those sites which are enhanced only slightly would be expected to provide less of a mitigation effect than those enhanced greatly, in terms of the number of people they would divert away from Ashridge Commons and Woods SSSI. Examples include enhanced access through guaranteed long-term availability of the land, the creation or expansion of a car park or the provision of a network of paths.

- 3.5.42. SANG which have an appreciable but clearly low level of public use and can be substantially enhanced to greatly increase the number of visitors also count in full. The identification of these sites should arise from evidence of low current use. This could be in a variety of forms, for example:
  - Experience of managing the site, which gives a clear qualitative picture that few visitors are present;
  - Quantitative surveys of visitor numbers;
  - Identified constraints on access, such as lack of gateways at convenient points and lack of parking;
  - Lack of usable routes through the site; and
  - Evidence that existing routes through the site are rarely used (paths may show little wear, be narrow and encroached on by vegetation)

## **Management Plans for Candidate SANGs**

- 3.5.43. A management plan is required to support any candidate SANG proposal. This must include:
  - An overview of the site, its description, location and adjoining uses;
  - An understanding of its topography and existing accessibility;
  - Information on the recreational routes proposed within the site, including if necessary where it links to other sites in the area;
  - An evaluation of the site against the expected and desirable criteria set out earlier in this section (see Table 4);
  - The proposed location of parking, points of access and the indicative routes for visitors to use on site;
  - Mechanisms for funding, including plans for enhancements, management and maintenance in the short, medium and longer term; and
  - Approach to monitoring the site for its effective use as a SANG.

## Visitor Surveys for Candidate SANGs

- 3.5.44. If required, visitor surveys will determine how much capacity exists for an existing public open space<sup>10</sup> to support additional visitors in the future. This will determine the extent to which that site could support new residential development, should it be taken forward as a SANG.
- 3.5.45. It is advised that a clear methodology is prepared and where feasible agreed with Natural England and/or the competent authority in advance of the surveys being undertaken. The following guidance is provided on what are key considerations for any such survey:
  - A tally count is required for at least two weekdays and one weekend day for each candidate SANG with existing public access.

 $<sup>^{</sup>m 10}$  Or existing greenspace which has access to the public and there is evidence of it being used

- Days do not need to be consecutive, however all tally counts should normally be undertaken in close proximity to one another (within 2-3 weeks).
- The hours of surveying should respond to the season and the amount of daylight available, taking account of other factors such as wooded areas which can generally be darker. A total of 8 hours of surveying per day is expected in summer months between 7am and 7pm. This reduces to 6 hours in winter months.
- Weather should be reasonably good for the time of year that the survey is being undertaken.
- Surveys should capture visitor access points that are generally well used.
- 3.5.46. When determining the capacity of an existing open space with the potential to become a SANG, the following calculation should be used.

A. Total	B.	C.	D. Capacity	E. Residual	F. Residual	G. SANG
visits per annum to	Equivalent no. of	Estimated Area (ha)	to Mitigate	Mitigation Capacity	area of SANG	capacity (equivalent
SANGs	visitors p.a				capacity available	no. of dwellings)
Average visitors a day x 365	A / 114 <sup>11</sup>	00.00ha	C/8 x 1000	D - B	E/1000 x 8	E/2.4

#### 3.6. Gateway site(s)

- 3.6.1. A gateway site is an innovative and emerging concept with regards to avoidance and mitigation measures at Ashridge Commons and Woods SSSI. The purpose of a Gateway is similar to that of SANG, to create an attractive alternative to Ashridge that deflect users away from there, reducing recreational pressures as a result.
- 3.6.2. A key difference between SANG and a gateway site is that the later needs to be well related to the existing Ashridge Estate and importantly on land outside of the Chilterns Beechwoods SAC. A gateway site should provide equivalent attractions and facilities sufficient to draw people away from more sensitive areas within Ashridge Estate that suffer the most from substantial recreational damage.
- 3.6.3. An example of this would be the honeypot location of Monument Drive which draws the majority of visitors from the surrounding area. If sufficient visitors were drawn to a nearby gateway site, it is likely that substantially less damage would occur.
- 3.6.4. A gateway site would need to demonstrate with reasonable certainty how visitors would be drawn away from the site, rather than encouraging more visitors through the provision of more facilities and attractions. With this, it is likely that further interventions within the protected parts of Ashridge Estate would likely need to occur in tandem.

<sup>&</sup>lt;sup>11</sup> The figure of 114 represents the average number of visits made per person to Ashridge Commons and Woods SSSI in a year.

- 3.6.5. Depending on the scale and location of a gateway site, it could serve as an alternative to SANG delivery that could serve one or more of the Councils within the Zone of Influence.
- 3.6.6. Gateway sites are expected to be a medium-term project, which will be worked upon once SANG and SAMMS are secured. The Councils will continue to work together with the National Trust and Natural England on exploring options for gateway sites alongside the delivery of SAMMS and SANG. Further guidance may be provided on this through a future review of this strategy.

## 4. Implementation, Monitoring, Review and Governance

#### 4.1. Implementation

- 4.1.1. All net new homes granted planning permission from 14 March 2022 will need to contribute towards the Strategic Access Management and Monitoring (SAMMS) Projects (listed in Appendix A or as superseded) and secure or make proportionate contributions towards the delivery of Suitable Alternative Natural Greenspace (SANG).
- 4.1.2. The developer of each net new home is required to pay the Council to which the affected development is located, a financial contribution to support the implementation of SAMMS projects in Appendix A. The Council will pass on these contributions to the National Trust for the sole purpose of implementing these or successor Strategic Access Management and Monitoring Strategy projects for the Chilterns Beechwoods SAC at Ashridge Commons and Woods SSSI.
- 4.1.3. The approach to the delivery of suitable SANG is a matter that is being progressed separately by each Council, reflecting the different stages each authority has reached with possible SANG and their respective Local Plans. Each authority will manage and maintain a list of SANG that have been agreed with Natural England, providing sufficient clarity on their status and capacity to accommodate additional growth as well as the catchment to which they serve.
- 4.1.4. The sums of monies will be secured via appropriate mechanisms as set out in Part B of this document and will be subject to an inflation related clause. In addition, the costs of individual components may be reviewed as part of the annual update based on the outcomes of individual project evaluation if this identifies that there has been either an underestimation or overestimation of the costs attributed. These contributions are in addition to any CIL, Section 278, Section 106 or other requirements that may arise through reforms to the planning system.

## 4.2. Monitoring and Review

- 4.2.1. It is important to recognise that the SAMMS costs provided in Appendix A are taken from a base year of 2022. Consequently, these costs will be updated on 1 April each year to take account of inflation. Build costs will be based on the Construction Output Price Indices published by the Office for National Statistics. Staff and consultancy costs will be based on any annual wage increase proposed by the National Trust, changes to on-costs as a result for changes in nationally set levels of employer contributions for National Insurance purposes, and Consumer Price Index for consultancy costs.
- 4.2.2. Monitoring of the SAMMS projects and further visitor surveys have been identified within the costings set out in Table 3. The Mitigation Strategy will be reviewed in three years' time (2025) and following that every five years. Should circumstances require it, future reviews may be brought forward. This will ensure that the strategy remains appropriate and fit for purpose to mitigate the impact of public access and disturbance threats for the Chilterns Beechwoods SAC at Ashridge Commons and Woods SSSI.
- 4.2.3. Monitoring of SANG will be undertaken by each Council respectively.

#### 4.3. Governance

- 4.3.1. Dacorum Borough Council, Buckinghamshire Council, Central Bedfordshire Council, St. Albans City and District Council, Hertfordshire County Council and the National Trust will operate and implement governance arrangements to ensure the mitigation strategy remains relevant and is monitored, reviewed and delivered.
- 4.3.2. The governance arrangements will cover a range of processes including:
  - the effective project management of the strategy;
  - the resources required to ensure it is maintained for a minimum period of 80 years;
  - timescales for implementation of avoidance and mitigation measures including SAMMS and SANG;
  - future reviews of the strategy;
  - the responsibilities of each party involved;
  - dispute resolution; and
  - any other general provisions.
- 4.3.3. The partner authorities and the National Trust will continue to liaise with Natural England on a regular basis to ensure the strategy remains effective and that mitigation is secured.

Part B – Detailed Local Guidance for Dacorum Borough Council



## 5. Dacorum Borough Council Spatial Policy Framework

- 5.1.1. This document is supported by the Core Strategy, which was adopted in 2013 and covers the plan period up to 2031.
- 5.1.2. Policy CS26 sets the relevant framework for this Mitigation Strategy, ensuring that designated sites such as the Chilterns Beechwoods SAC remains protected through future growth.

Policy CS26: Green Infrastructure:

The Green Infrastructure Network will be protected, extended and enhanced. Habitat management zones, projects and more detailed policies will be set out in a Supplementary Planning Document and related Action Plan(s).

National and local Biodiversity Action Plans will be supported. Designated sites will be protected and opportunities taken to link them with the wider Green Infrastructure Network.

Development and management action will contribute towards:

- the conservation and restoration of habitats and species;
- the strengthening of biodiversity corridors;
- the creation of better public access and links through green space; and
- a greater range of uses in urban green spaces.

Open spaces will be managed in accordance with the Council's Green Space Strategy.

## 6. How Dacorum Borough Council will secure contributions

- 6.1.1. As set out in Part A of this document, proposals that are screened in will be required to make financial contributions toward SAMMS and
  - a) contributions towards strategic SANG; or
  - b) direct delivery of a bespoke SANG solution in accordance with the guidance set out in Part A of this document.
- 6.1.2. The Council will secure contributions for SAMMS and SANG through one of two legal mechanisms available. These are tailored to suit the scale and location of the scheme proposed.

#### Option 1: Unilateral Undertaking (UU) under Section 106

6.1.3. This is most suited to smaller developments.

Reason: A Unilateral Undertaking can be provided at the application stage which commits to the contributions being paid prior to commencement of development. A UU template is available which meets the Council's requirements. The UU gives certainty that mitigation will be provided at the appropriate time after planning permission is granted and gives the Council sufficient powers to enforce in cases of non-payment. Certain legal information is required when submitting a UU. It can only be entered into by the landowner and proof of title will be required. The UU is a legal agreement which is registered as a land charge against the property.

6.1.4. A UU should only be used where contributions are being made to SAMMS and to a Strategic SANG. A UU is not feasible where the applicant is proposing a bespoke SANG solution.

A template Unilateral Undertaking form is available at www.dacorum.gov.uk/sac.

6.1.5. The need to prepare a UU will be a new process for many applicants to undertake. Further guidance on how the Council will apply this is set out in Section 8.

## Option 2: Section 106 Agreement (S.106 Agreement)

6.1.6. This is most suited to larger scale developments that are required to deliver other significant infrastructure or financial payments through a S.106 Agreement.

Reason: Larger developments are generally required to deliver other forms of infrastructure on site or provide financial contribution in lieu, and provide other important elements such as affordable housing. The mechanism for securing these is through a S.106 Agreement - this is drawn up by the landowner's solicitor and the Council's legal team but can include multiple parties. Given that such a legal agreement will already be progressed for such proposals, it can be extended to include the securing of necessary contributions and/or the delivery of a bespoke SANG solution.

- 6.1.7. A S.106 agreement is registered as a land charge against the property in the same way as the UU.
- 6.1.8. Given that S.106 agreements are common for larger scale developments, the process for delivering these is relatively unchanged.
- 7. Strategic SANG managed by Dacorum Borough Council
- 7.1. Allocations Protocol where Strategic SANG Capacity is limited
- 7.1.1. As the capacity of Council-led Strategic SANG is limited the Council proposes to manage this through an Allocations Protocol. The following details how the Council will approach allocating capacity provide by its own SANG sites.
- 7.1.2. The purpose of the protocol is to ensure that the Council provides a SANG solution to those developments where it is genuinely not possible for this to be provided on site, to allow the Council to ensure a continual and predicable supply of new homes across the Borough and to avoid the Council needing to impose future Borough wide restrictions on new housing development.
- 7.1.3. The SANG allocation criteria only applies to qualifying development that requires capacity at a Council-led Strategic SANG. The provision of a bespoke SANG solution is not subject to any allocations protocol.
  - When Strategic SANG capacity will not be made available
- 7.1.4. Capacity at one or more of the Council-led Strategic SANGs should not be assumed to be available to all applications that are screened in at Stage 1 and subject to appropriate assessment (Stage 2). Applications may be refused while some approved schemes may never get delivered. It is important that the capacity of the Council's own Strategic SANG is allocated in a manner that ensures the effective delivery of mitigation.
- 7.1.5. For this reason, <u>Strategic SANG capacity will not be allocated</u> to affected proposals in the following circumstances:
  - **Permission is refused:** Development that is refused permission will not be allocated any Strategic SANG capacity.
  - **Appeals**: Subsequent to permission being refused, the Council will not allocate any Strategic SANG capacity for proposals that are appealed<sup>12</sup>.
  - Inappropriate Development in the Green Belt: Where it is determined that a proposal constitutes inappropriate development in the Green Belt, it will not be allocated any Strategic SANG capacity<sup>13</sup>.

<sup>&</sup>lt;sup>12</sup> The Council will seek to retain SANG capacity for those schemes that are refused by the Council but allowed at appeal. However, the Council cannot guarantee that SANG capacity will exist at the time the appeal is determined.

- 7.1.6. In such instances, the applicant will be expected to seek an alternative form of SANG capacity or deliver its own bespoke SANG solution.
- 7.1.7. This guidance does not apply to any emerging and separate gateway mitigation proposals.

#### When Strategic SANG capacity will be prioritised

- 7.1.8. While the Council will do all that it can to make the capacity of its Strategic SANGs available to developments, capacity will be limited and schemes will need to be prioritised for a period until additional capacity can be sourced. In addition, to avoid the Council needing to impose Borough wide restrictions in the future the Council will retain 10% of existing capacity to allow developments of less than 9 homes to progress.
- 7.1.9. The Council has set out the overarching considerations behind the Allocations Protocol above. In addition to these the Council needs to ensure that its SANG capacity is made available to those developments that are best placed to deliver the spatial strategy and policy priorities for the Borough. The list below presents the order to which specific schemes will be prioritised<sup>13</sup>:
  - 1. Development consisting of 100% affordable housing, including rural exception sites which are located within the catchment of a Strategic SANG that has sufficient capacity, or are up to 9 dwellings elsewhere in the Borough;
  - 2. Developments of up to 9 dwellings or equivalent;
  - Developments of up to 50 dwellings or equivalent where these are:
     a) situated within the built-up area of the six main settlements of Hemel Hempstead,
     Berkhamsted, Tring, Kings Langley, Bovingdon and Markyate; and
     b) are located within the catchment of a Strategic SANG that has sufficient capacity;
  - 4. Developments of up to 100 dwellings or equivalent where these are:
    a) situated within the built-up area of the six main settlements of Hemel Hempstead,
    Berkhamsted, Tring, Kings Langley, Bovingdon and Markyate; and
    b) are located within the catchment of a Strategic SANG that has sufficient capacity;
  - **5.** Any other developments that are allocated within the Council's development plan where these are located within the catchment of a Strategic SANG that has sufficient capacity;
  - **6.** Developments in excess of 9 dwellings or equivalent elsewhere in the borough, provided they are located within the catchment of a Strategic SANG that has sufficient capacity.
- 7.1.10. To ensure that the Council's very limited supply of SANG is used effectively the Council will require schemes of 50 dwellings or more, through a legal agreement to commit to delivery timescales. Any development that falls behind will have SANG capacity removed.

<sup>&</sup>lt;sup>13</sup> The Allocations Protocol will also apply to permitted developments considered through the prior approval process where a regulation 77 application is being made.

- 7.1.11. Notwithstanding the guidance set out below, Dacorum Borough Council has absolute discretion in how it allocates its Strategic SANG capacity to future developments. The Council also reserves the right to amend the Allocations Protocol as appropriate to reflect changing circumstances. It is therefore crucial that prospective developers engage with the Council at an early stage (ideally through pre-app or PPA) to reserve capacity.
- 7.1.12. Where proposals do not form part of the priority list set out above, the Council will expect such schemes to deliver their own bespoke SANG or alternatively a solution to securing SANG elsewhere will need to be agreed with Natural England and/or Dacorum Borough Council.
  - Early Warning System for Strategic SANG capacity
- 7.1.13. Applications will be monitored regularly against the capacity of Strategic SANG and an early-warning system where capacity issues arise or changes are expected to come into effect will be made available to applicants on the Council's website at <a href="https://www.dacorum.gov.uk/sac">www.dacorum.gov.uk/sac</a>.
- 7.1.14. The early-warning system will make clear if capacity of Strategic SANG is becoming limited.
- 8. Changes to the Planning Application Process for Qualifying Development
- 8.1. Expectations of Applicants
- 8.1.1. Applicants will need to familiarise themselves with additional processes in order for their application to be progressed in a timely manner. This section prevents a short overview of what to expect.
  - In advance of submitting a planning application
- 8.1.2. There are a number of factors that an applicant needs to consider before submitting an application:

How will I mitigate the development that I want to bring forward?

- An applicant must contribute towards SAMMS at the rate put forward by the Council;
   AND AN APPLICANT MUST EITHER
- contribute towards a Strategic SANG at the rate put forward by the Council. For SAMMS and Strategic SANG. The applicant will need to look at the Council's website at www.dacorum.gov.uk/sac for the most up to date costs.

OR

 deliver a bespoke SANG solution. For this, the applicant should first speak to the Council and/or Natural England through the pre-application process about the bespoke SANG solution, to ensure it meets the relevant criteria. It is therefore important to ask: Can I afford to pay for all of these measures?

- 8.1.3. For the legal requirements to be met, there needs to be reasonable certainty that the mitigation is in place ahead of the development being completed (for residential development, it needs to be in place ahead of occupation).
- 8.1.4. The applicant will need to be confident that they can pay the expected contributions before development has commenced on site, to allow sufficient time for these to be converted into actual mitigation at Ashridge Commons and Woods SSSI and at Strategic SANG sites as appropriate.
- 8.1.5. Where a proposal is expected to deliver a bespoke SANG solution, this is also expected to be delivered ahead of the development being completed. Most bespoke SANG solutions generally cost more than contributions towards a Strategic SANG site.
- 8.1.6. If the applicant is unwilling to commit to the payment of contributions as a minimum by entering into a legal agreement, then the Council cannot be satisfied that the development will be appropriately mitigated and cannot grant permission.
  - How can I secure Strategic SANG that is identified by the Council?
- 8.1.7. The most appropriate method for reserving Strategic SANG capacity is to apply directly to the Council for this in advance of a planning application being submitted, ideally through a formal pre-app or PPA process. A small administration fee will apply to cover the cost of officer time as part of this SANG reservation process. This process can guarantee capacity for the applicant for a three month period prior to an application being submitted (or other agreed timescale). If permission is granted, then the capacity will be reserved as follows:
  - for developments of 50 units and more so far as the agreed delivery timescales are met (see 7.1.10);
  - for developments of less than 50 units for three years from the date of the permission.
- 8.1.8. The Council may seek to contact the applicant for a progress update, or undertake a site visit to determine the status of the site, at any time, but in particular when it appears that delivery timescales are not being met.
- 8.1.9. Notwithstanding the points in 8.1.7 if there is no reasonable prospect that the contributions will be secured, and the development lawfully commencing before the expiry of the planning permission, the Council may withdraw the reserved capacity. This would enable capacity to be used for other schemes that would benefit from it in the short term, particularly if overall capacity is limited. In such circumstances the applicant/landowner will be notified in advance of this decision being made. Provided there is sufficient capacity available, the applicant can still make the necessary contributions ahead of commencement of development.
- 8.1.10. If an applicant wishes to progress with an application and does not reserve any capacity with the Council in advance, then regard should be given to the allocations protocol set out

in Section 7 and also to the early warning system on the Council's website at www.dacorum.gov.uk/sac.

8.1.11. In such circumstances, the Council cannot guarantee capacity to the applicant, although will endeavour to do. Where Strategic SANG capacity issues exist, the Council will request an extension of time with the applicant to enable further capacity to be made available.

Alternatively, the applicant may seek to identify their own bespoke SANG solution and seek to bring this forward in tandem with the live application.

#### How is mitigation secured?

- 8.1.12. In order to have certainty that mitigation can be delivered, contributions are secured through either a Unilateral Undertaking or a Section 106 agreement. These are legally binding documents that tie the landowner of the site to deliver contributions. They are also legally enforceable if payment is not made in a timely manner ahead of the commencement of development.
- 8.1.13. In order to progress a UU or Section 106 agreement in a timely manner alongside the application, legal and monitoring costs need to be secured early in the process.

## After submitting the planning application / Application is under consideration

- 8.1.14. If the applicant/landowner has completed the Unilateral Undertaking form and submitted this as part of the planning application, then this will be processed by the Council to ensure the correct information is provided. The Council will contact you if any of the information submitted is not correct or does not align with the details of the planning application.
- 8.1.15. If the applicant/landowner does not submit a Unilateral Undertaking, then the applicant will be requested early in the process to complete one and submit it to the Council.
- 8.1.16. If the applicant seeks to progress a wider Section 106 agreement due to the likelihood that additional infrastructure requirements and other matters may need to be secured, then this will be progressed as normal in tandem with the with the application.
- 8.1.17. So long as the details set out in either of the two legal agreements are correct, then the application can be progressed to the point of determination.

# Case officer made a recommendation to approve or refuse the application

- 8.1.18. If the case officer recommends approving the application, then the legal agreement will need to be completed before the planning decision is issued. This will be uploaded onto the Council's legal and monitoring systems. There is nothing further required from the applicant at this stage.
- 8.1.19. If the case officer recommends refusing the application and a decision is subsequently issued, then the legal agreement will not be progressed any further. Where the applicant

- has requested capacity from the Council's Strategic SANG as part of the application, it will no longer have access to that capacity on refusal of the application.
- 8.1.20. Where an application is taken to Development Management Committee for their final view, the legal agreement will be considered after the Committee come to their view on whether to approve or refuse the scheme.

## Subsequent applications linked to the original planning permission

- 8.1.21. Where a legal agreement has been completed and the original application is approved, then any subsequent and related applications such as the discharge of conditions or reserved matters should be progressed as normal.
- 8.1.22. The only exception to this is where a material change is proposed, such as a change in the total number of residential units for example.

## Development is about to commence on site

- 8.1.23. The legal agreements will normally require contributions to be made ahead of the commencement of development/redevelopment of a site in line with the agreed planning permission.
- 8.1.24. The onus is on the applicant to notify the Council that development is about to commence. At this stage, the applicant will be requested to pay the necessary contributions by means of an invoice which explains how the payment can be made.
- 8.1.25. Once paid, the contributions will be non-refundable as it is expected that the development will come forward at that time.

#### <u>Development of the site is delayed</u>

- 8.1.26. The legal agreement remains active for as long as the planning permission exists<sup>14</sup>. As mentioned earlier, the Council will actively monitor applications that contribute towards Strategic SANG. In exceptional circumstances the Council may revoke this capacity where there is evidence that deliverability of the scheme is an issue.
- 8.1.27. If a significant delay is expected or occurs, it is recommended that the applicant contacts the Council to update them on the delay and to provide an estimated time for when development will likely commence on site. This enables the Council to better monitor delivery of Strategic SANG and ensure that there remains an active interest in bringing the site forward.

# Development has commenced on site but no contributions have been made

8.1.28. There may be circumstances where this exists. If the applicant fails to notify the Council that development has commenced, then they must do so as soon as is reasonably practical.

<sup>&</sup>lt;sup>14</sup> The planning permission would not longer exist if it expires, is varied through a subsequent application or is quashed following a successful legal challenge.

- 8.1.29. The Council will be actively monitoring the delivery of planning permissions. Monitoring the status of sites is already undertaken on a regular basis. The Council may undertake additional site visits as necessary.
- 8.1.30. Where the Council has not been informed that development has commenced and contributions have not been secured, then the Council will seek to bring forward enforcement action on short notice.

# A planning permission expires

8.1.31. In such instances where no contributions have been secured and the planning permission expires, the existing legal agreement will no longer be effective. This clause will be set out within the legal agreement itself.

# Appendix A: SAMMS Projects and Costs table

Type of measure	Measure	Description	Capital/ one-off Cost	Annual Cost	No. years (annual cost)	Total Cost	Phasing
*Veteran trees	Root protection barriers and protective mulching	Interventions around particular trees to resolve & prevent issues from trampling damage. Informed by monitoring results.	£40,000	£2,500	80	£240,000	Medium
*Veteran trees	Selective tree felling along rides	Tree felling to create space for path diversions around root protection zones and to create space for visitors to move and for protection barriers/root protection measures	£8,000	£2,000	20	£48,000	Medium
*Veteran trees	[Next generation] veteran and notable tree root protection barriers and protective mulching	Works on next generation of veterans to ensure protection of root impact zones from trampling. To include root protection barriers and mulching.		£2,500	80	£200,000	#N/A

Type of measure	Measure	Description	Capital/ one-off Cost	Annual Cost	No. years (annual cost)	Total Cost	Phasing
		Targeted work at selected rides/sections of rides to make them more resilient by widening them to enable increased light levels and more wind to reach and dry the ground. One-off piece of work which will not need repeating, but scope for work					
*Rides and path mitigation	Ride widening (Targeted as agreed with NE)	to be spread across more than 1 year.	£20,000		1	£20,000	#N/A
*Rides and path	Establishment of thick	Annual phased management of vegetation, to promote the establishment of scrub species along ride edges by planting and/or temporary barriers to protect vegetation from trampling. Also includes chestnut pale fencing and					
mitigation	rideside vegetation	dead hedging.		£7,500	80	£600,000	#N/A

Type of measure	Measure	Description	Capital/ one-off Cost	Annual Cost	No. years (annual cost)	Total Cost	Phasing
*Rides and path mitigation	Soil decompaction	Equipment purchase to enable NT Staff to carryout aeration process over time, supporting faster recovery of soil compaction and mitigating against further compaction as a result of visitor numbers to the estate going forwards.	20000	2,000	80	£180,000	Medium
*Rides and path	Track/path surfacing and	Budget to support the sustainable management of visitors to the SAC. Initial funding to enable a pulse of repair work and surfacing, to improve resilience / protection of the SAC, including cost for additional repair and maintenance work to tracks, as appropriate within the landscape and where agreed					
*Access management infrastructure	Temporary (seasonal) ride closures, and signs / hurdles etc	with NE and other parties.  Temporary ride closures using hurdles and signs etc. Includes fencing either side of temorary gates. Undertaken as necessary, informed by spatial	£880,000 £20,000	£10,000	80	£1,680,000 £180,000	#N/A Medium

Type of measure	Measure	Description	Capital/ one-off Cost	Annual Cost	No. years (annual cost)	Total Cost	Phasing
		plan and monitoring data. Where common land, options are limited but still potential for signs asking people not to use particular routes or paths.					
*Access management	Access interpretation, signage and waymarking, inc. electronic interpretation	New access interpretation materials informed by spatial plan with aim of informing, influencing and guiding visitors around the estate.	£150,000	£6,000	80	£630,000	Medium
*Access management		A frames or other temporary signs to provide further means of communication with visitors to inform and guide to or from parts of the estate that may be sensitive at points throughout	62.000		20		!:
*Communications (Infrastructure	Active visitor guidance to indicate which locations / car parks are available. Mitigating against parking abuse & unwanted	the year.  Live management of parking spaces – e.g. electronic signs or apps to give visitors live warning that parking was at	£2,000	£200	80	£18,000	Medium
and Parking)	vergeside parking	capacity at particular locations	£25,000	£500	80	£65,000	#N/A

Type of measure	Measure	Description	Capital/ one-off Cost	Annual Cost	No. years (annual cost)	Total Cost	Phasing
*Access management infrastructure	Provision of cycling infrastructure*	Provision of secure bike parking, dedicated signs for identified routes. Other minor infrastructure to direct cyclists and encourage more sustainable travel options (£15,000 estimated).	£15,000	£500	80	£55,000	Medium
*Access management infrastructure	Provision of dog waste bins (and litter bins)	8 additional dog waste bins and budget for emptying and replacement on 10 year basis	£4,800	£3,680	80	£299,200	Medium
*Staff (National Trust)	Delivery Officer x 1	Post to oversee implementation of measures, project manage elements, monitor budgets and reporting.		£50,200	80	£4,016,000	Short
*Staff (National Trust)	Ranger posts	2 Permanent Staff roles to provide engagement & 'in person' communication, awareness raising, face-face contact and work with delivery officer to implement projects on the ground		£81,500	80	£6,520,000	Medium

Type of measure	Measure	Description	Capital/ one-off Cost	Annual Cost	No. years (annual cost)	Total Cost	Phasing
*Staff (Local Planning Authorities)	Shared SAC Officer	1 Permanent Staff role to support the timely collection and monitoring of SAMM contributions for the partner authorities. Role will liaise directly with the National Trust to ensure measures are being delivered alongside growth, will produce regular reports for the authorities and any other responsibilities as agreed with the partners.		£47,660	15	£714,900	Short
*Visitor infrastructure and parking	Protection of roadside verges and control of unauthorised parking	Range of options possible to restrict verge parking. Options include dragon's teeth, banks, verge-side posts, legal options (e.g. double red lines on all through roads, boundary to boundary of the Estate)	£50,000	£2,500	80	£250,000	Medium
*Monitoring	Visitor counts	Automated visitor and vehicle counts to provide standardised data on visitor levels and use	£10,000	£10,400	20	£218,000	Medium

Type of measure	Measure	Description	Capital/ one-off Cost	Annual Cost	No. years (annual cost)	Total Cost	Phasing
*N/100:touing	Vicitoriatoria	Face-face visitor interviews to gather data on home postcodes, behaviour and general awareness (e.g.		C1E 000	10	C240 000	Madicus
*Monitoring	Visitor interviews	interaction with rangers)  Targeted ecological work to provide data on condition of rides, recreation impacts etc.  Carefully designed to feed into		£15,000	16	£240,000	Medium
*Monitoring	Ecological impact surveys	adaptive management.  Specialist monitoring of veteran trees, to check for root exposure, compaction, and compaction-related decline, further halo thinning or other interventions required in response to changing recreational impacts on veteran trees in close proximity to key areas, paths and trails throughout the SAC. This survey is in addition to the existing approach which		£3,750	80	£300,000	Medium
*Monitoring	Veteran trees, health, condition and checks	incorporates all veteran and notable trees across the		£1,000	80	£80,000	Medium

Type of measure	Measure	Description	Capital/ one-off Cost	Annual Cost	No. years (annual cost)	Total Cost	Phasing
		estate, creating management guidance for conservation care.			,		
*Spatial Plan	Production of prioritised spatial plan to guide monitoring and adaptive management	Work by Delivery Officer with consultant support to develop a strategy which will cover spatial elements of mitigation, plus communication and monitoring to ensure prioritised approach with phased elements and adaptive measures.	£20,000	£2,000	20	£60,000	Short
Total including							
contingency						£16,614,100	
10% contingency						£1,661,410	
Total including contingency						£18,275,510	

Appendix B: Planned Housing Growth within the 12.6km Zone of Influence

Council (Administrative Area)	Total number of planned homes
Dacorum Borough Council	10,308
Central Bedfordshire Council	8,913
Buckinghamshire Council (North and Central)	12,359
Buckinghamshire Council (East)	213
St. Albans City and District Council	256
Total	32,049

# **Glossary and Abbreviations**

**500** metre Avoidance Zone. A 500 metre 'Avoidance Zone' is established for residential development around Ashridge Commons and Woods SSSI. Within the zone there is a presumption against development, i.e. ensuring no increase in the number of dwellings there.

**Competent Authority.** It is the legal responsibility of each Local Planning Authority to ensure that any plans or projects do not undermine the integrity of a protected site such as the Chilterns Beechwoods SAC. The Local Planning Authority can sometimes be referred to as the 'Competent Authority'. In the situation where a planning application is subject to an appeal, the Competent Authority then becomes the Planning Inspectorate, acting on behalf of the Secretary of State.

**DTA Handbook**– **David Tyldesley Associates Handbook**. The handbook is used by Natural England, the Government's statutory nature conservation organisation and is widely considered to be an appropriate basis for the Habitats Regulations Assessment of plans and projects.

HRA / Habitats Regulations Assessment. This refers to the several distinct stages of Assessment which must be undertaken in accordance with the Conservation of Habitats and Species Regulations 2017 (as amended) and the Conservation of Offshore Marine Habitats and Species Regulations 2017 (as amended) to determine if a plan or project may affect the protected features of a habitats site before deciding whether to undertake, permit or authorise it. European Sites and European Offshore Marine Sites identified under these regulations are referred to as 'habitats sites' in the National Planning Policy Framework.

**NPPF / National Planning Policy Framework.** The NPPF sets out government's planning policies for England and how these are expected to be applied.

**PPG – Planning Practice Guidance.** This is a website where guidance is provided from Government on a wide range of planning matters. The PPG is available using the following link <a href="https://www.gov.uk/government/collections/planning-practice-guidance">https://www.gov.uk/government/collections/planning-practice-guidance</a>

**Qualifying Development -** Applications that are screened in at Stage 1 of the Habitats Regulations Assessment and must be subject to appropriate assessment (Stage 2).

**SAC / Special Area of Conservation.** Such designations exist because of a possible threat to the special habitats or species which they contain and to provide increased protection to a variety of animals, plants and habitats of importance to biodiversity both on a national and international scale.

**SAMMS / Strategic Access Management and Monitoring Strategy** A SAMMS provides a strategy to mitigate the potential in-combination impacts of new housing and other qualifying development in the vicinity of the Chilterns Beechwoods SAC. The mitigation and avoidance measures included in SAMMS related directly to the protected site which in this instance is Ashridge Commons and Woods SSSI.

**SANG / Suitable Alternative Natural Greenspace.** This is the name given to the green space that is of a quality and type suitable to be used as mitigation with the purpose of deflecting visitors away in part or wholly from the protected site.

**SEA / Strategic Environmental Assessment.** Strategic environmental assessment is a systematic decision support process, aiming to ensure that environmental and possibly other sustainability aspects are considered effectively in policy, plan and program making.

**SSSI / Site of Special Scientific Interest.** This is a formal conservation designation. Usually, it describes an area that's of particular interest to science due to the rare species of fauna or flora it contains - or even important geological or physiological features that may lie in its boundaries.

**UU / Unilateral Undertaking.** A Unilateral Undertaking is a simplified version of a planning agreement, which is relatively quick and straightforward to complete, and is entered into by the landowner and any other party with a legal interest in the development site.

**ZoI / 12.6 kilometre Zone of Influence.** A Zone of Influence extending from 500 metres from the edge of the Ashridge Commons and Woods SSSI to 12.6 kilometres from the edge of the same SSSI. Within this zone, new growth will likely result in an increase in visitors and use of those sites. This results in increasing recreational disturbance and adversely affect the species and habitats of the protected site.